Name:

(г

Date:



Can you find and colour in Egypt on the map of Africa below? When you have done that, use the words to fill in the gaps in the sentences about Egypt.

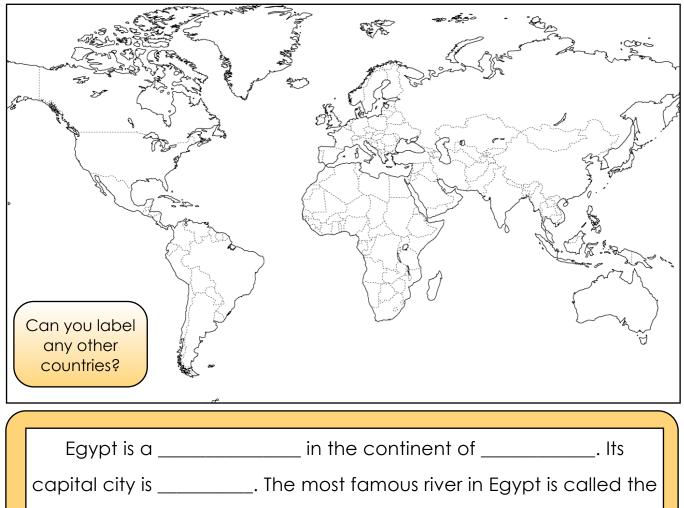


Egypt is a country in the continent of The capital city							
is The	is The most famous river in Egypt is called the						
Egypt is surrounded by three countries: Israel, Libya							
and It is also surrounded by two seas: the							
Mediterranean Sea and the							
-							
<u>Word Bank</u>	Red Sea	Sudan					
Africa	Cairo	Nile					

Name: _

Date: _

Can you find and label Egypt on the world map below? When you have done that, use the words to fill in the gaps in the sentences about Egypt.



_____. Egypt shares borders with three other countries. These

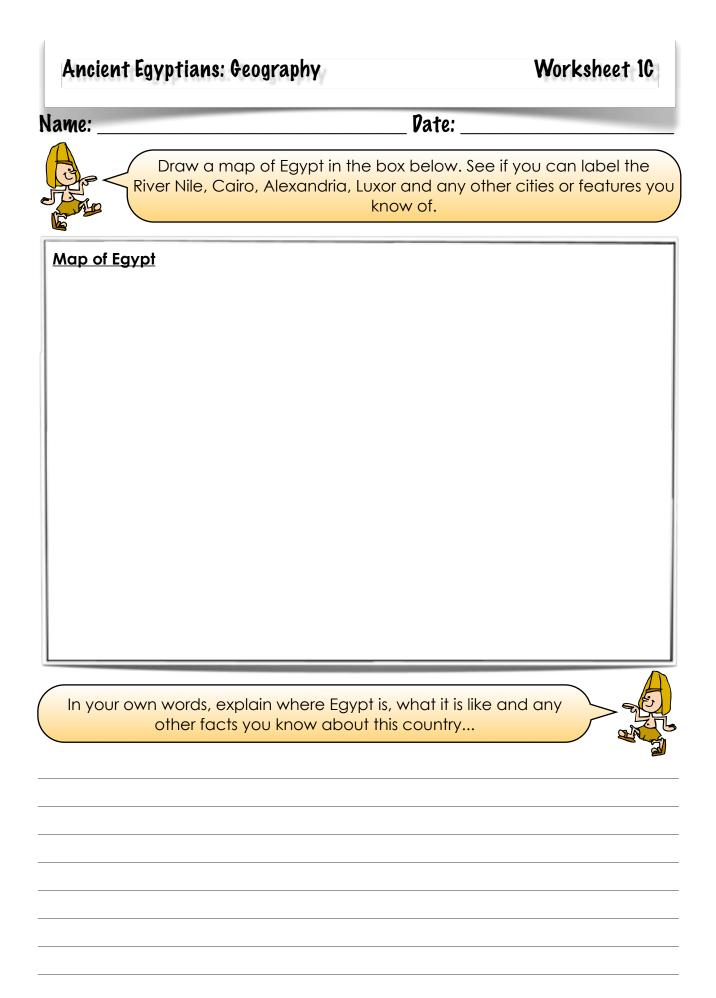
countries are _____, ____ and _____. It is

also surrounded by two seas: the ______ Sea and the ______ Sea. Egypt has an area of around 385,229 square

_____. Most people who live in Egypt live near the river because

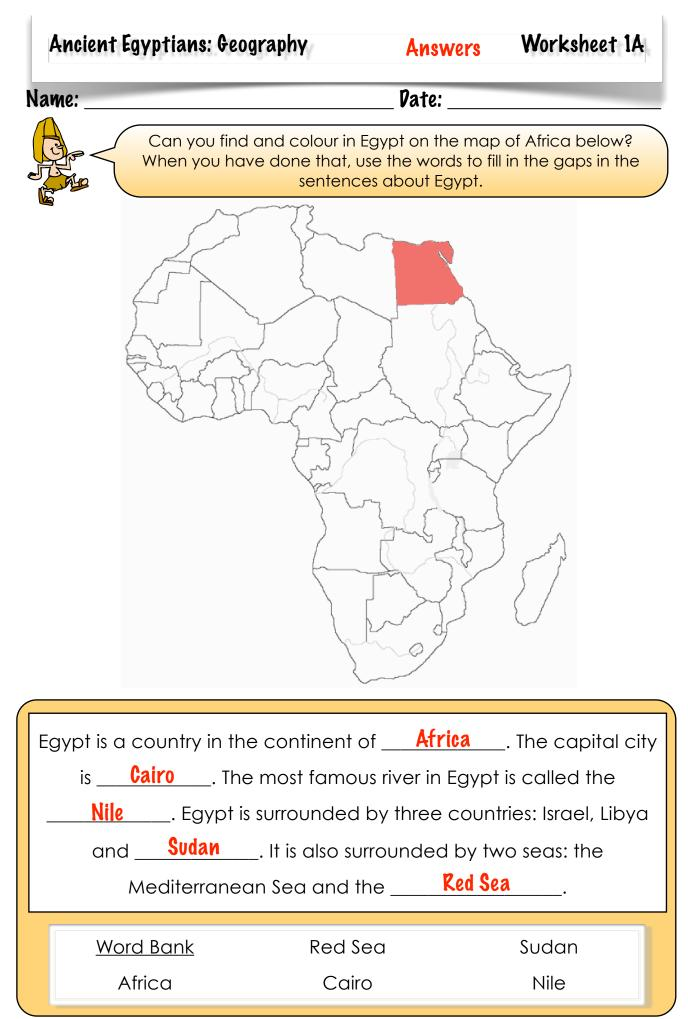
the rest of the land is _____.

Israel Red desert Sudan Libya Mediterranean		ountry Cai Red dese		Nile Libya	miles Mediterranean
---	--	------------------------	--	---------------	------------------------



Question Cards

Which continent is Egypt in?	What is the name of the main river in Egypt?	Is Egypt a continent, a country or a city?		
Answer: Africa	Answer: The River Nile	Answer: A country		
Which country sits to the west of Egypt?	Which country sits to the south of Egypt?	Which country sits to the east of Egypt?		
Answer: Libya	Answer: Sudan	Answer: Israel		
What is the capital city of Egypt?	Which sea lies to the north of Egypt?	Which sea lies to the east of Egypt?		
Answer: Cairo	Mediterranean Sea	Answer: The Red Sea		
What is Egypt mostly made up of? Desert, farmland or mountains?	Which continent borders Egypt?	Is Egypt situated on the Tropic of Cancer, Tropic of Capricorn or the equator?		
Answer: Desert	Answer: Asia	Answer: Tropic of Cancer		
opyright © PlanBee Resources Ltd 2016 www.planbee.co				



Answers Works

Worksheet 1B

Name:

Date:

Can you find and label Egypt on the world map below? When you have done that, use the words to fill in the gaps in the sentences about Egypt.



Egypt i	sa <u>coun</u>	try in t	he continer	nt of <u>Afr</u>	rica . Its	
capital city is Cairo The most famous river in Egypt is called the						
<u>Nile</u>	Nile Egypt shares borders with three other countries. These					
countries	s are Lib	<u>ya , </u>	lsrael a	nd <u>Suc</u>	lan It is	
also surro	ounded by t	wo seas: th	ne <u>Medit</u>	erranean	Sea and	
the <u>Ked</u> Sea. Egypt has an area of around 385,229 square						
miles . Most people who live in Egypt live near the river because						
the rest of the land is <u>desert</u> .						
<u>Word Bank</u> Israel	country Red	Cairo desert	Africa Sudan	Nile Libya	miles Mediterranean	